# APPLICATION OF EXPERT SYSTEM FOR ANDROID-BASED FOOD LAND SUITABILITY AND HOLTICULTURE

Lis Saumi Ramdhani<sup>1</sup>; Desi Susilawati<sup>2</sup>; Rizal Amegia Saputra<sup>3\*</sup>

<sup>1,2</sup>Program Studi Sistem Informasi, <sup>3</sup>Program Studi Sistem Informasi Akuntansi Universitas Bina Sarana Informatika www.bsi.ac.id lis.lud@bsi.ac.id<sup>1</sup>, desi.dlu@bsi.ac.id<sup>2</sup>, rizal.rga@bsi.ac.id<sup>3</sup> (\*) Corresponding Author

Abstract— Plant land suitability is a way of evaluating the characteristics of planted landbased on certain criteria to determine which types of plants are most suitable for planting in that land, land suitability has not been utilized properly by farmers due to limited knowledge about the varieties of plant types that can be planted in their land, selection The types of plants are still based on traditions and elements of the surrounding agricultural environment which are only limited to a few types of plants without taking into account the suitability of the plants planted to their land characteristics. For this reason, an expert system application was created to help farmers determine the suitability of land for food crops and horticulture on an Android basis because on an Android basis it can make it easier for users, especially farmers to determine the suitability of their land without the need to find a plant land expert and can easily accessible to anyone, anywhere. To produce a good expert system, the research method will be used, namely the certainty factor method. The results of testing expert system applications with certainty factor methods are proven to be able to provide accurate land suitability information.

# *Keywords: Expert System, Food Plants & Horticulture, Method Certainty Factor*

Intisari— Kesesuaian lahan tanaman merupakan suatu cara evaluasi karakteristik lahan tanam berdasarkan kriteria-kriteria tertentu untuk menentukan jenis tanaman yang paling cocok untuk ditanam dilahan tersebut, kesesuaian lahan belum dimanfaatkan dengan baik oleh para petani dikarenakan keterbatasan pengetahuan mengenai varietas jenis tanaman yang dapat ditanam dilahan mereka, pemilihan jenis tanaman masih didasarkan kepada tradisi dan unsur lingkungan pertanian disekitar yang hanya terbatas pada beberapa jenis tanaman tanpa memperhitungkan kesesuaian tanaman yang ditanam terhadap karakter lahan mereka. Untuk itu, dibuatkan sebuah aplikasi sistem pakar untuk membantu para petani menentukan kesesuaian lahan tanaman pangan dan hortikultura dengan berbasis android, karena dengan berbasis android dapat memudahkan para pengguna dapat menentukan petani khususnva agar kesesuaian lahannya dengan tidak perlu mencari seorang pakar lahan tanaman dan bisa dengan mudah diakses oleh siapa saja, dimanapun. Untuk menghasilkan sistem pakar yang baik maka akan digunakan metode penelitian yaitu metode certainty factor. Hasil pengujian aplikasi sistem pakar dengan certainty factor, terbukti mampu metode memberikan informasi kesesuaian lahan yang akurat.

*Kata Kunci:* Sistem Pakar, Tanaman Pangan & Hortikultura, Metode certainty factor

# INTRODUCTION

Indonesia has great potential in agricultural production, it can even become a world food barn, this can be achieved by increasing agricultural productivity which plays an important role in achieving food sovereignty, which is also a priority for the government(Tan, Merdikawati, Amri, & Tan, 2016). In increasing the productivity of agricultural products, both quality and quantity can be done by conducting land evaluations(Putrawansvah & Arif, 2018), In essence, land evaluation can be carried out by comparing the requirements for land use with the quality of the resources available on the land(Sitimaria, Rajamuddin, & Zainuddin, 2019). With the evaluation of land cultivation and knowing the types of plants suitable for this land, it can help farmers to increase crop productivity and reduce the problem of crop failure. In various fields, at present, there has been much use of artificial intelligence (AI) to help their work, one of the most widely used branches of artificial intelligence, namely expert systems(Rahmi Ras, Nelly Astuti, & Efori, 2017). The existence of an expert system helps a lot in various types of work, one of which is in the field of agriculture, in agriculture, an expert system can help farmers gain knowledge before carrying out the agricultural process on their land(Sevani, Marimin, & Sukoco, 2009).

In this expert system research using the certainty factor method, because the certainty factor method can provide accurate results based on the calculation results of the predetermined weights chosen by the user and can provide answers to problems that are not certain to be true(Halim & Hansun, 2016). Many programming languages can be used in the implementation of expert systems, in this study using an android-based application, which with an android-based expert system can help users dig up information and get knowledge through the user's smartphone anywhere and anytime(Nurajizah & Saputra, 2018).

There have been many researchers who have researched land suitability expert systems, such as research conducted (Sulistiyani, 2019) discusses the design of an expert system to determine the suitability of the types of crops and land conditions, in this study a 2.9 value system can be generated for results by reality and a value of 3.0 for the results of helping users, as well as for the satisfaction of respondents for the entire expert system is worth 2.9. Meanwhile, the view of the expert system is still too standard and less attractive, it is worth 2.6. According to research (Rahayu, Regasari, Putri, & Widodo, 2018) discusses the decision support system for selecting food plants is based on soil conditions using the Electre and TOPSIS methods, with the Electre and TOPSIS methods as decision support resulting in an accuracy of 85.714%. According to research (Putrawansvah & Arif, 2018) discussing the expert system determining the suitability of agricultural land for fruit cultivation with the forward chaining method, the test results of the application show that the application is feasible & can be used. According to research (Egasari, Puspitaningrum, & Prawito, 2017) discusses expert systems in identifying land suitability for plantation crops using the Bayes method and forward chaining inference, from the results of system validity testing conducted on 60 land data using the Bayes method, an accuracy rate of 75% is produced. According to research (Yusida, Kartini, Nugroho, & Muliadi, 2017) discusses the implementation of fuzzy Tsukamoto in determining land suitability for rubber and oil palm plants, the results obtained from the expert system application are prioritized land suitability data for planting in a land. According to research (Saputra & Mustafidah, 2016) discussing the expert system determining the level of land suitability in teak plants with the forward chaining method, the results of the study show that the forward chaining method can show the level of land suitability for teak plant types.

Of the six related studies above, there are similarities, namely in the expert system of land

suitability, but what distinguishes this study is the suitability of land which is discussed more towards land for food and horticulture, the method used uses certainty factors and the application used is based on applications. android. This application is expected to help farmers in determining food and horticultural land to prevent crop failure.

#### **MATERIALS AND METHODS**

#### **Data Collection Technique**

In this study, expert data collection techniques were obtained in several ways, namely:

- a. Direct observation or observation of relevant places that are competent in the field of agriculture, especially regarding land and soil as a planting medium.
- b. Interviews with several experts who work as land cultivators or farmers and objects who are competent in the fields of land and agriculture, including staff from Dinas Pertanian Perikanan dan Ketahanan Pangan Kota Sukabumi.
- c. Literature study from books, scientific articles, as well as from various internet websites that provide information relevant to the research taken.

#### **Expert System Development Method**

In this study, the method used is the Certainty Factor method for the manufacture of an expert system of land suitability for food and horticulture which is applied to android-based applications.

The Certainty Factor (CF) method was proposed by Shortliffe and Buchanan in 1975 to accommodate the inexact reasoning of an expert (Gaol, 2020). he following is the equation for the Certainty Factor method (Rahmah & Saputra, 2017):

#### CF(H,E) = MB(H,E) - MD(H,E) .....(1)

Note:

CF(H, E): certainty factor of hypothesis H which is influenced by symptoms (evidence) E. The amount of CF ranges from -1 to 1. The value of -1 shows absolute distrust while the value of 1 indicates absolute trust.

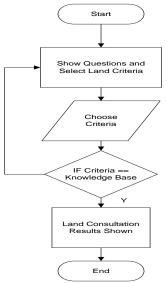
MB(H, E): a measure of increased belief against hypothesis H which is influenced by the E phenomenon (between 0 and 1).

MD(H, E): a measure of increased disbelief in the hypothesis H that is affected by the E phenomenon (between 0 and 1).

#### **Expert System Algorithm**

Before the expert system is applied, first design the algorithm of the expert system. This

algorithm is used to explain as well as describe the process of how the application of the Androidbased land suitability and the horticultural expert system runs. To describe the algorithm of this expert system using flowcharts and logic or pseudocode functions. The following is Figure 1 algorithm design on the expert system created:



Source: (Ramdhani, Susilawati, & Saputra, 2020)

Figure 1. Expert System Algorithm

. . . .

#### **Expert Table Knowledge Base**

From the results of interviews with five experts in the field of agriculture, a conclusion can

be drawn regarding the suitability of land for food crops and horticulture. The knowledge base of the five experts can be described in table 2 as follows:

								kpert T							
	K001	K002	K003	K004	K005	K006	K007	K008	K009	K010	K011	K012	K013	K014	K015
T001															
T002															
T003															
T004															
T005															
T006															
T007															
T008															
T009															
T010															
T011															
T012															
T013															
T014															
T015															
T016															
T017															
T018															
T019															
T020															

Source: (Ramdhani, Susilawati, & Saputra, 2020)

Description in Table 2 as follows:

The first line shows the land criteria for food crops and horticulture among them: Criteria Code K001 Temperature 15-20 oC K002 Temperature 21-25 oC K003 Temperature 26-32oC K004 Water Availability 50-200 K005 Water availability 200-500 K006 Water Availability 500-800 K007 Water availability 800-1300 K008 Soil depth> 50 K009 Soil depth> 75 K010 Base Saturation> 35 K011 Base Saturation> 50 K012 pH H2O 6.0-6.5 K013 pH H2O 6.6-7,0 K014 pH H2O 5.0-5.9 K015 pH H2O 7,1-7,9

The first column of the table describes the rules for plant types, including:: T001 Shallots, Garlic, Broccoli, Wheat T002 Biet, Carrot T003 Cantaloupe, Fruit Tomato, Vegetable Tomato T004 Red Chili, Soybeans T005 Corn, Sweet Potatoes **T006** Chickpeas T007 Long Beans, Green Beans, Chickpeas T008 Peanuts, Paprika **T009** Potatoes T010 Radish. Mustard T011 Melon, Cucumber T012 Pineapple T013 Gogo Rice T014 Padi Tadahujan, Padi Sawah T015 Pare T016 Watermelon T017 Sorghum T018 Taro T019 Eggplant T020 Cassava

And in table 3 also explains the percentage value of suitability based on land criteria, which is taken based on experts in their fields, namely:

Table 3. Value of Criteria for Planted Land

Land Criteria Data	Weight
Temperature 15-20 oC	0,5
Temperature 20-25 oC	0,5
Temperature 26-30 oC	0,6
Water Availability 50-200	0,8
Water availability 200-500	0,7
Water availability 500-800	0,6
Water availability 800-1300	0,6
Soil Depth> 50	0,2
Soil Depth> 75	0,2
Base Saturation> 35	0,2
Base Saturation> 50	0,3
рН Н2О 6,0-6,5	0,6
рН Н2О 6.6-7.0	0,4
pH of H2O 5.0-5.9	0,7
рН Н2О 7,1-7,9	0,7
Source: (Indra. 2020)	

# Source: (Indra, 2020)

# **Expert Rules**

After being shown the expert table such as table 3, an expert rule is obtained to determine the types of food and horticultural crops based on land criteria, including:

- a. Rule plants Shallots, Garlic, Broccoli, Wheat
  - If = "[K011] Base Saturation> 50

And "[K008] Soil depth> 50

- And "[K001] Temperature Temperature 15-20 oC And "[K006] Water availability 500-800
- And "[K015] H20 pH 7,1-7,9

- b. Rule Biet and Carrot Plants If = "[K011] Base Saturation> 50 And "[K008] Soil depth> 50 And "[K001] Temperature Temperature 15-20 oC And "[K005] Water availability 200-500 And "[K014] H20 pH 5.0-5.9
- c. Rule Cantaloupe, Fruit Tomatoes, Vegetable Tomatoes, Cabbage If = "[K011] Base Saturation> 50 And "[K008] Soil depth> 50 And "[K002] Temperature 21-25 oC And "[K006] Water availability 500-800 And "[K013] H20 pH 6,6-7,0
- d. Rule Red Chili and Soybean Plants *If* = "[K010] Base Saturation> 35 And "[K009] Soil depth> 75 And "[K002] Temperature 21-25 oC And "[K007] Water availability 800-1300 And "[K015] H20 pH 7,1-7,9
- e. Rule Corn and Sweet Potatoes If = "[K012] Base Saturation> 50 And "[K009] Soil depth> 75 And "[[K002] Temperature 21-25 oC And "[K007] Water availability 800-1300 And "[K013] H20 pH 6,6-7,0
- f. Rule Chickpea Plants If = "[K011] Base Saturation> 50 And "[K009] Soil depth> 75 And "[K001] Temperature Temperature 15-20 oC And "[K005] Water availability 200-500 And "[K015] H20 pH 7,1-7,9
- g. Rule Long Beans and Green Beans If = "[K011] Base Saturation> 50 And "[K009] Soil depth> 75 And "[K001] Temperature Temperature 15-20 oC And "[K005] Water availability 200-500 And "[K013] H20 pH 6,6-7,0
- h. Rule Peanut and Paprika Plants If = "[K010] Base Saturation> 35 And "[K009] Soil depth> 75 And "[K003] Temperature Temperature 26-32oC And "[K004] Water availability 800-1300 And "[K014] H20 pH 5.0-5.9
- i. Rule Potato Plants If = "[K010] Base Saturation> 35 And "[K009] Soil depth> 75 And "[K001] Temperature Temperature 15-20 oC And "[K004] Water availability 50-200 And "[K012] H20 pH 6,0-6,5
- j. Rule Radish and Mustard Plants If = "[K010] Base Saturation> 35 And "[K009] Soil depth> 75 And "[K001] Temperature Temperature 15-20 oC And "[K005] Water availability 200-500 And "[K012] H20 pH 6,0-6,5
- k. Rule Melon and Cucumber Plants

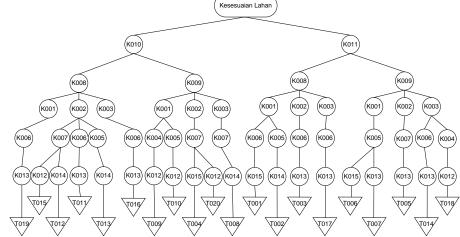
If = "[K010] Base Saturation> 35 And "[K008] Soil depth> 50 And "[K002] Temperature 21-20 oC And "[K006] Water availability 500-800 And "[K013] H20 pH 6,6-7,0 l. Rule Pineapple *If = "[K010] Base Saturation> 35* And "[K008] Soil depth> 50 And "[K002] Temperature 21-25 oC And "[K007] Water availability 800-1300 And "[K012] H2O pH 6,0-6,5 m. Rule Upland Rice Plants *If* = "[K010] Base Saturation> 35 And "[K008] Soil depth> 50 And "[K003] Temperature Temperature 26-32 oC And "[K005] Water availability 200-500 And "[K012] H20 pH 6,0-6,5 n. Rule Tadahujan Rice and Paddy Sawah Plants *If* = "[K011] Base Saturation> 50 And "[K009] Soil depth> 70 And "[K003] Temperature Temperature 26-32 oC And "[K006] Water availability 500-800 And "[K013] H20 pH 6,6-7,0 o. Rule Pare plant *If = "[K010] Base Saturation> 35* And "[K008] Soil depth> 50 And "[K002] Temperature 21-25 oC And "[K007] Water availability 800-1300 And "[K0114] H20 pH 5.0-5.9 p. Rule Watermelon Plants *If* = "[K010] Base Saturation> 35

And "[K008] Soil depth> 50 And "[K003] Temperature Temperature 26-32 oC

And "[K006] Water availability 500-800 And "[K013] H20 pH 6,6-7,0 q. Rule Sorghum Plants *If = "[K011] Base Saturation> 50* And "[K003] Temperature Temperature 26-32 oC And "[K006] Water availability 500-800 And "[K008] Soil depth> 50 And "[K013] H20 pH 6,6-7,0 r. Rule Taro Plants If = "[K011] Base Saturation> 50 And "[K009] Soil depth> 75 And "[K003] Temperature Temperature 26-32 oC And "[K004] Water availability 50-200 And "[K012] H20 pH 6,0-6,5 s. Rule Eggplant plant If = "[K010] Base Saturation> 35 And "[K008] Soil depth> 50 And "[K001] Temperature Temperature 15-20 oC And "[K006] Water availability 500-800 And "[K013] H20 pH 6,6-7,0 t. Rule Cassava Plants *If = "[K010] Base Saturation> 35* And "[K010] Soil depth> 75 And "[K002] Temperature 21-25 oC And "[K007] Water availability 800-1300 And "[K012] H20 pH 6,0-6,5

# **Expert Decision Tree**

After an expert rule is formed, after that an expert tree is created to describe the expert rules that are related to each other, here is a Figure 2 Expert decision tree below:



Source: (Ramdhani, Susilawati, & Saputra, 2020)

Figure 2 Expert Decision Tree

# **RESULTS AND DISCUSSION**

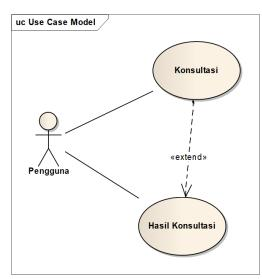
# A. Software Requirements Analysis

1. Analysis Stages

The system requirements of the expert system application to determine the suitability of an Android-based planting area are: User Pages:

- A1. User Select Main Menu
- A2. User Select Menu Consultation
- A3. User Select Menu Crop List
- A4. User Select Menu About Application
- 2. Use Case Diagram Consultation Page

In the use case diagram, the consultation page illustrates the business process, the user conducts consultations, and will display the results of the consultation, here is Figure 3 use case diagram of the consultation page below:



Source: (Ramdhani, Susilawati, & Saputra, 2020) Figure 3. User Use Case Diagram

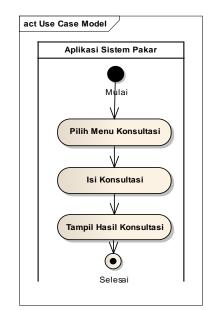
The description of the User Page Use Case Diagram can be explained in table 6, namely:

Table 6. Description of the User Use Case Diagram

Use Case Name	User Diagram				
Requirement	A1-A2				
Goal	Users get the results of the consultation on the land suitability of food crops and horticulture				
Pre-condition	Users answer consultation questions				
Post-condition	Users consult through the android application				
Failed end	The user cancels the				
condition	consultation				
Primary Actor	User				
Main Flow/Basic	1. The user selects the				
Path	consultation menu				
	2. Users fill in their data				
	3. Users consult by				
	answering consultation				
	questions				

Source: (Ramdhani, Susilawati, & Saputra, 2020)

3. User Page Activity Diagram Activity diagrams show user activity in using the application. The following figure 4 Activity diagram on the user page:

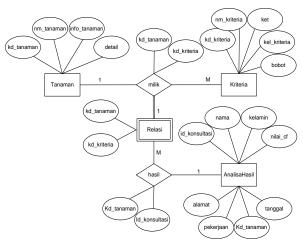


Source: (Ramdhani, Susilawati, & Saputra, 2020) Figure 4. ERD Expert System Application

#### B. Design

#### 1. Database Design

The form of the Entity-Relationship Diagram used in this Android-based expert system is as shown in Figure 5 below:



Source: (Ramdhani, Susilawati, & Saputra, 2020) Figure 5. ERD Expert System Application

2. User Interface Design

a. Main Menu Display

The first expert system application is run and will display the main menu, as shown in Figure 6 below:



- Source: (Ramdhani, Susilawati, & Saputra, 2020) Figure 6. Main Application Page
- b. Application Menu Display

Users can display all menus in the application, as shown in Figure 7 below:

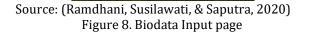


Source: (Ramdhani, Susilawati, & Saputra, 2020) Figure 7. Application Menu page

c. Biodata Input Display

When the user is going to consult, the user is asked to enter data in the application, as shown in Figure 8 below:





d. Question Display

The user selects several questions - land suitability that has been input based on processed results, here is a picture of 9 display questions in the land suitability expert system application:

1.	Kadar Kejenuhan Basa?
	Kejenuhan basa adalah kadar PH pada
	tanah, kejenuhan basa >35 berarti PH
	tanah cendrung asam, dan kejenuhan
	basa >50 berarti PH tanah cendrung
	Basa
	●>35
	○ >50
2.	Kedalaman Tanan?
	Satuan kedalaman tanah adalah centi
	meter (CM)
	●>50
	○ >75
5.	PH H2O?
	Kadar PH air (H2O) ditentukan
	berdasarkan rentan kadar air yang
	mengaliri lahan
	6,0-6,5
	○ 6,6-7,0
	○ 5,0-5,9
	○ 7,1-7,9

# Source: (Ramdhani, Susilawati, & Saputra, 2020) Figure 9. Question page

# e. Result Display

After the user selects the questions on the consultation page, the system will then display the results of the possible suitability of cropland, as shown in Figure 10 below:

and the second second	The second se					
0	2	kriteria	1. Kejenuhan Basa > 35 2. Kedalaman Tanah > 50 3. Ketersediaan Air 500-800			
	EMUNGKINAN AIAN LAHAN TANAM		4 . Temperatur Suhu 15-20 5 . pH H2O 6,6-7,0			
DATA PENG		Keterangan	Hasil pakar yang menunjukka untuk kriteria lahan sebagai			
DATA PENG	GUNA :		berikut :			
Nama	Desi		Kejenuhan Basa > 35			
Jenis	Wanita		Kedalaman Tanah > 50 Ketersediaan Air 500-800			
Kelamin			Temperatur Suhu 15-20			
Alamat	Sukabumi		pH H2O 6,6-7,0 yaitu tanaman "Terung"			
Pekerjaan	Karyawan		yaitu tanaman Terung			
		Konsultasi Ul	ang Cetak			
HASIL ANAL	LISA TERAKHIR :					
Nilai CF	0.981					
Tanaman	TO19   Terung					

Source: (Ramdhani, Susilawati, & Saputra, 2020) Figure 10. Land Suitability Results Page

# CONCLUSION

This expert system of land suitability for food crops and horticulture was created to assist the community, especially farmers, in obtaining information about the types of plants that best match their land criteria, so that good crop production results are obtained in terms of quality and quantity. This expert system is designed based on android, making it easier to use. Also, by using the Android application, the information obtained will be more real-time and can be used immediately anywhere and anytime as long as it is connected to the internet. For further research, it is hoped that application testing will use methods such as the User Acceptance Test (UAT), to measure the level of acceptance of application users.

#### REFERENCE

- Egasari, A., Puspitaningrum, D., & Prawito, P. (2017). Sistem Pakar Identifikasi Kesesuaian Lahan Untuk Tanaman Perkebunan Di Provinsi Bengkulu Dengan Metode Bayes Dan Inferensi Forward Chaining. *Rekursif*, *5*(2), 134–146.
- Gaol, N. Y. L. (2020). Sistem Pakar Mendiagnosa Penyakit Tanaman Buah Citrus (Lemon) Mengggunakan Metode Certainty Factor. Jurnal SAINTIKOM (Jurnal Sains Manajemen Informatika Dan Komputer), 19(1), 1–10.
- Halim, S., & Hansun, S. (2016). Penerapan Metode Certainty Factor dalam Sistem Pakar Pendeteksi Resiko Osteoporosis dan Osteoarthritis. Jurnal ULTIMA Computing, 7(2), 59–69. https://doi.org/10.31937/sk.v7i2.233
- Nurajizah, S., & Saputra, M. (2018). Sistem Pakar Berbasis Android Untuk Diagnosa Penyakit Kulit Kucing Dengan Metode Forward Chaining. *None*, *14*(1), 7–14.
- Putrawansyah, A. F., & Arif, B. A. (2018). Sistem Pakar Menentukan Kesesuaian Lahan Pertanian Untuk Budidaya Buah-Buahan Pagar Alam Sumsel. Seminar Nasional Teknologi Informasi Dan Komunikasi (SEMNASTIK), 674– 681. Palembang.
- Rahayu, N. P., Regasari, R., Putri, M., & Widodo, A. W. (2018). Sistem Pendukung Keputusan (SPK)
  Pemilihan Tanaman Pangan Berdasarkan Kondisi Tanah Menggunakan Metode ELECTRE dan TOPSIS. Jurnal Pengembangan Teknologi Informasi Dan Ilmu Komputer, 2(8).
- Rahmah, J., & Saputra, R. A. (2017). Penerapan Certainty Factor Pada Sistem Pakar Diagnosa Penyakit Saluran Pencernaan Ayam Broiler.

*Jurnal Informatika*, 4(1), 94–102.

- Rahmi Ras, F., Nelly Astuti, H., & Efori, B. (2017). Perancangan Sistem Pakar Diagnosa Penyakit Asidosis Tubulus Renalis Menggunakan Metode Certainty Factor Dengan Penelusuran Forward Chaining. *Media Informatika Budidarma*, 1(1), 13–16.
- Ramdhani, L. S., Susilawati, D., & Saputra, R. A. (2020). *Laporan Akhir Penelitian Dosen Pemula Dari ristekdikti*. Sukabumi.
- Saputra, F. D., & Mustafidah, H. (2016). Sistem Pakar Menentukan Tingkat Kecocokan Lahan Untuk Tanaman Jati Menggunakan Metode Forward Chaining ( The Expert System Determine About Fitting Grade Of The Field For Tectonic Grandis By Forward Chaining Methode ). Juita, IV, 37–47.
- Sevani, N., Marimin, M., & Sukoco, H. (2009). Sistem Pakar Penentuan Kesesuaian Lahan Berdasarkan Faktor Penghambat Terbesar ( Maximum Limitation Factor ) Untuk Tanaman Pangan. JURNAL INFORMATIKA, 10(1), 23–31.
- Sitimaria, S., Rajamuddin, U. A., & Zainuddin, R. (2019). Evaluasi kesesuaian lahan untuk pengembangan tanamankakao ( theobroma cacao l .) Di desa boyantongo kecamatan parigi Land Suitability Evaluation for Cocoa ( Theobromacacao L .) Development. *Agrotekbis*, 7(4), 477–484.
- Sulistiyani, E. (2019). Perancangan Sistem Pakar untuk Penentuan Kesesuaian Jenis Palawija dan Kondisi Lahan. Applied Technology and Computing Science Journal, 1(2), 86–92. https://doi.org/10.33086/atcsj.v1i2.856
- Tan, K. G., Merdikawati, N., Amri, M., & Tan, K. Y. (2016). Analisis Daya Saing Provinsi dan Wilayah Menjaga Momentum Perunmbuhan Indonesia Edisi 2014. Singapore: World Scientific.
- Yusida, M., Kartini, D., Nugroho, R. A., & Muliadi, M. (2017). Implementasi Fuzzy Tsukamoto Dalam Penentuan Kesesuaian Lahan Untuk Tanaman Karet Dan Kelapa Sawit. *Klik - Kumpulan Jurnal Ilmu Komputer*, 4(2), 233. https://doi.org/10.20527/klik.v4i2.115